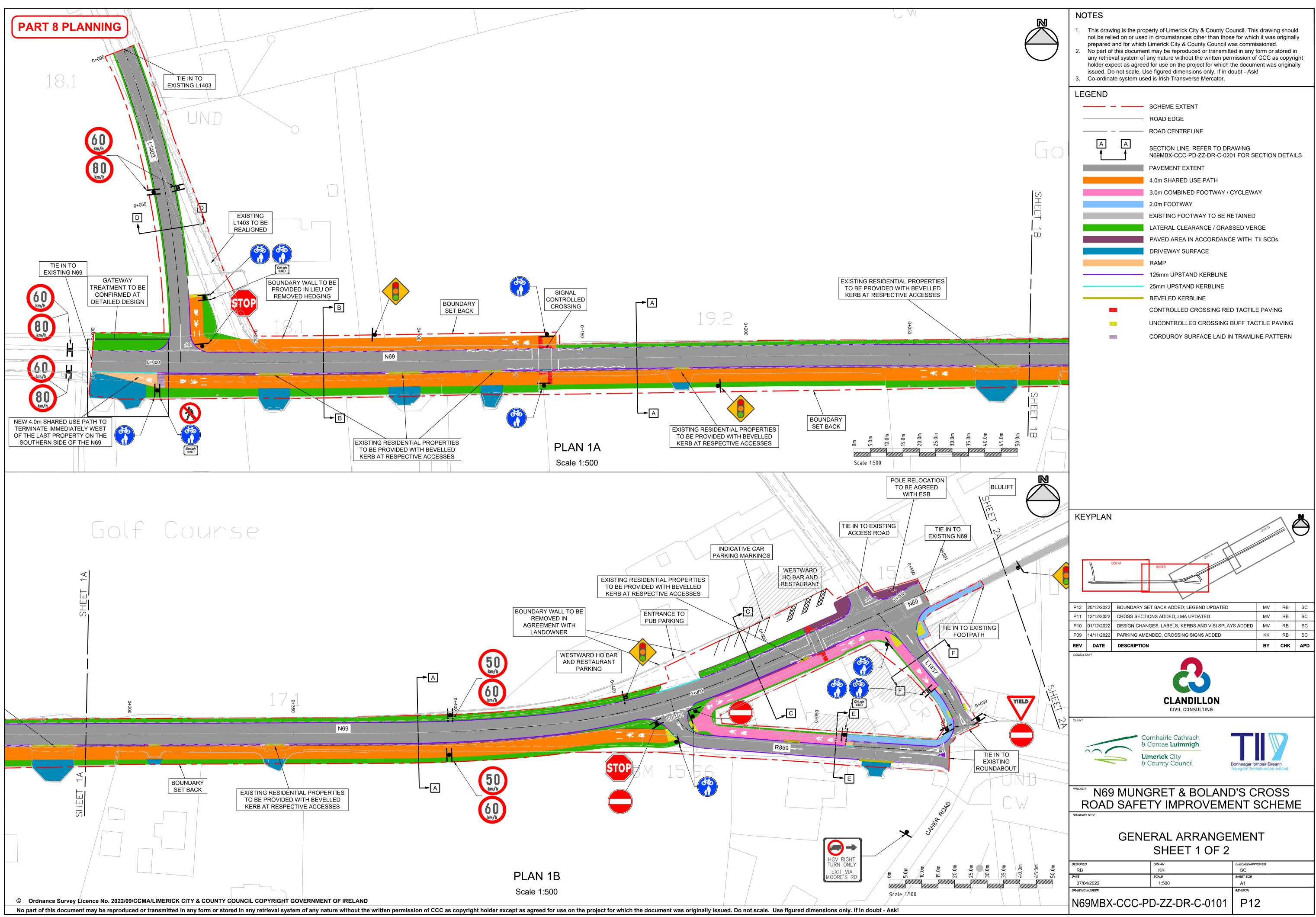
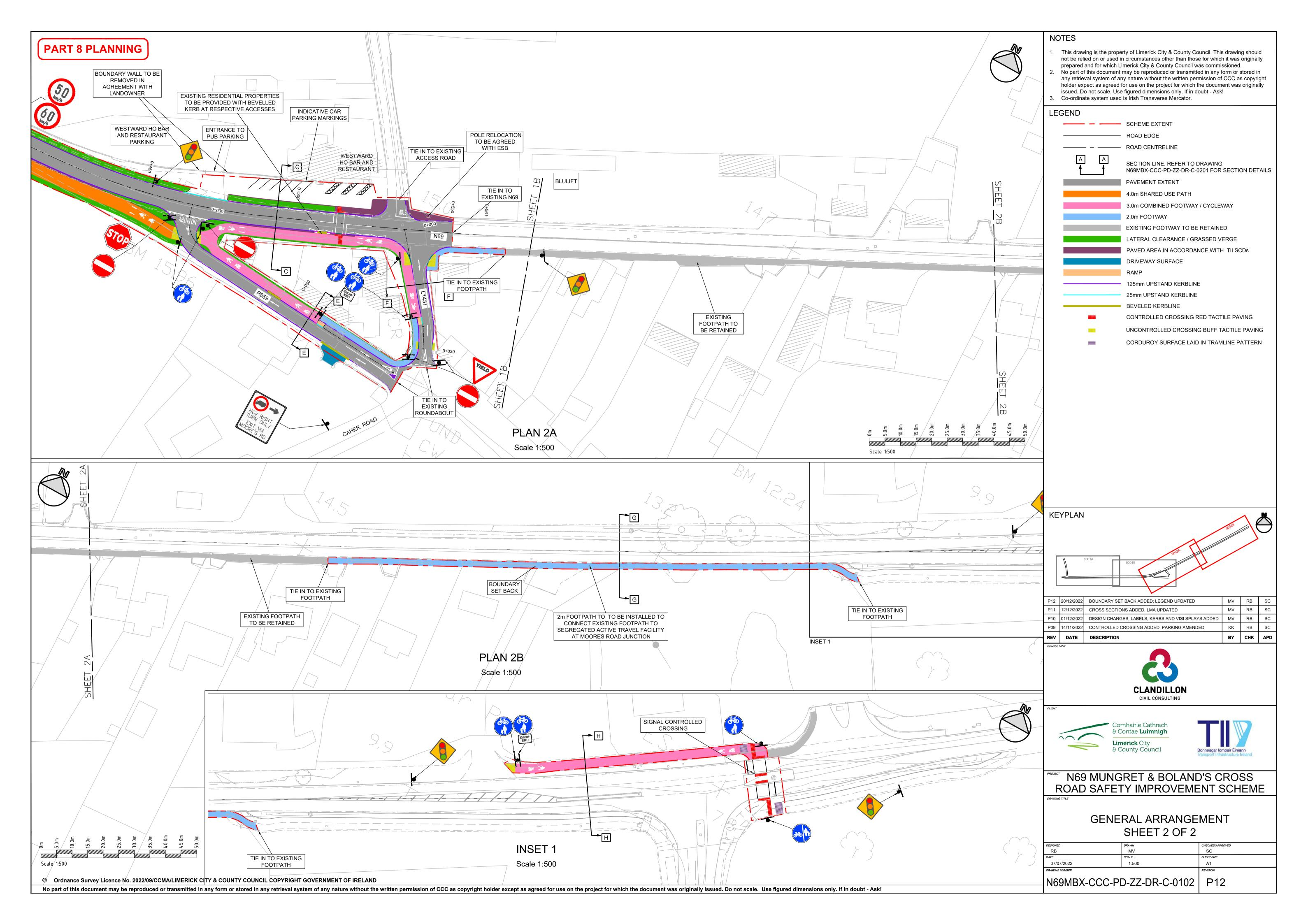
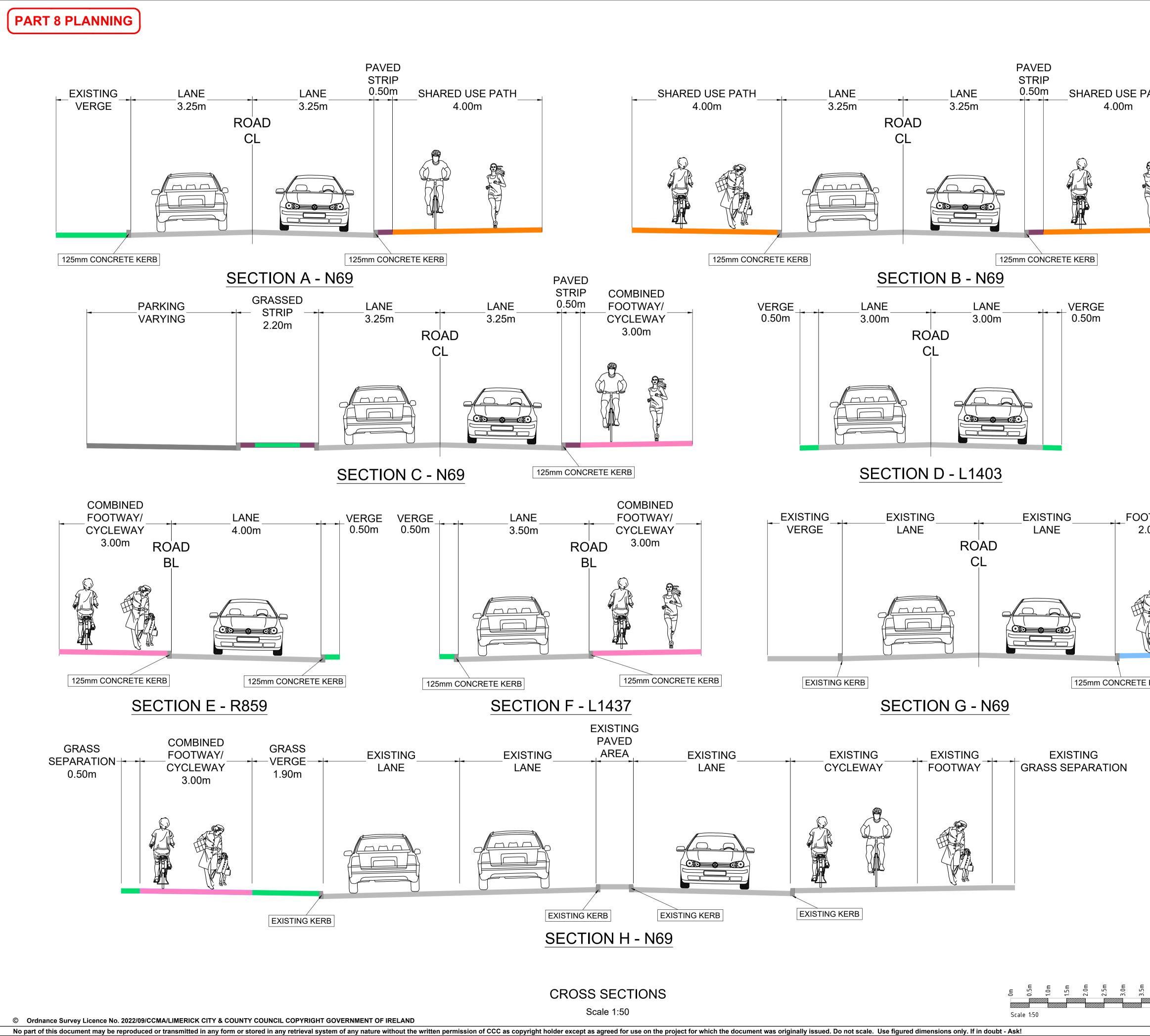


	<ol> <li>NOTES</li> <li>This drawing is the property of Limerick City &amp; County Council. This drawing should not be relied on or used in circumstances other than those for which it was originally prepared and for which Limerick City &amp; County Council was commissioned.</li> <li>No part of this document may be reproduced or transmitted in any form or stored in</li> </ol>				
	<ul> <li>any retrieval system of any nature without the written period</li> <li>holder expect as agreed for use on the project for which t</li> <li>issued. Do not scale. Use figured dimensions only. If in do</li> <li>Co-ordinate system used is Irish Transverse Mercator.</li> </ul>	mission of he docum	CCC as ent was	s copyri	ght
ny (	SCHEME EXTENT				
T.3					
T N	KEYPLAN			(	Č
et Cemetery					
	P03       13/12/2022       PART 8 PLANNING         P02       13/09/2022       PART 8 PLANNING - DRAFT         P01       05/08/2022       PART 8 PLANNING         P00       07/04/2022       PART 8 PLANNING         REV       DATE       DESCRIPTION		КК КК МV КК <b>ВY</b>	RB RB RB RB	SC SC SC SC
	CONSULTANT				
	CLANDILLON CIVIL CONSULTING				
	Comhairle Cathrach & Contae Luimnigh Limerick City & County Council	3onneagar Ion Tansport Infra	npair Éirea	inn Ireland	
	PROJECT N69 MUNGRET & BOLAND'S CROSS ROAD SAFETY IMPROVEMENT SCHEME			E	
	SITE LOCATION PLAN				
160.0m 160.0m 180.0m 200.0m	DESIGNED     DRAWN       RB     KK	checked/appr SC	OVED		
	DATE         SCALE           07/02/2022         1:2000           DRAWING NUMBER         Image: Content of the second	SHEET SIZE A1 REVISION			
	N69MBX-CCC-PD-XX-DR-C-0001	P03	3		







	<ol> <li>NOTES</li> <li>This drawing is the property of Limerick City &amp; County Conot be relied on or used in circumstances other than those prepared and for which Limerick City &amp; County Council wa</li> <li>No part of this document may be reproduced or transmitter any retrieval system of any nature without the written perrholder expect as agreed for use on the project for which the issued. Do not scale. Use figured dimensions only. If in dots</li> <li>Co-ordinate system used is Irish Transverse Mercator.</li> </ol>	e for which it was originally as commissioned. ed in any form or stored in nission of CCC as copyright ne document was originally
ATH	LEGEND	
TWAY 00m	KEYPLAN	Č
KERB	P05       20/12/2022       PART 8 PLANNING         P04       12/12/2022       PART 8 PLANNING         P03       13/09/2022       PART 8 PLANNING - DRAFT         P02       01/09/2022       PART 8 PLANNING         REV       DATE       DESCRIPTION	MV RB SC MV RB SC KK RB SC KK RB SC BY CHK APD
	CLIENT COMhairle Cathrach & Contae Luimnigh Limerick City & County Council	NT SCHEME
4.0m 4.5m 5.0m	DESIGNED RB DATE 24/03/2022 DRAWING NUMBER N69MBX-CCC-PD-ZZ-DR-C-0201	CHECKEDIAPPROVED SC SHEET SIZE A1 REVISION P05