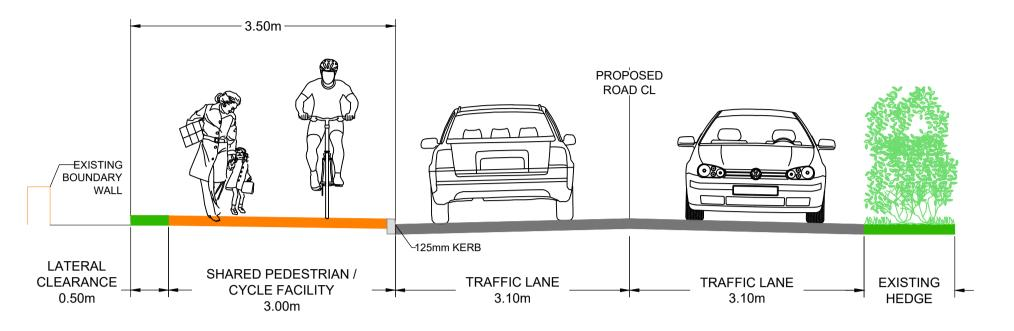
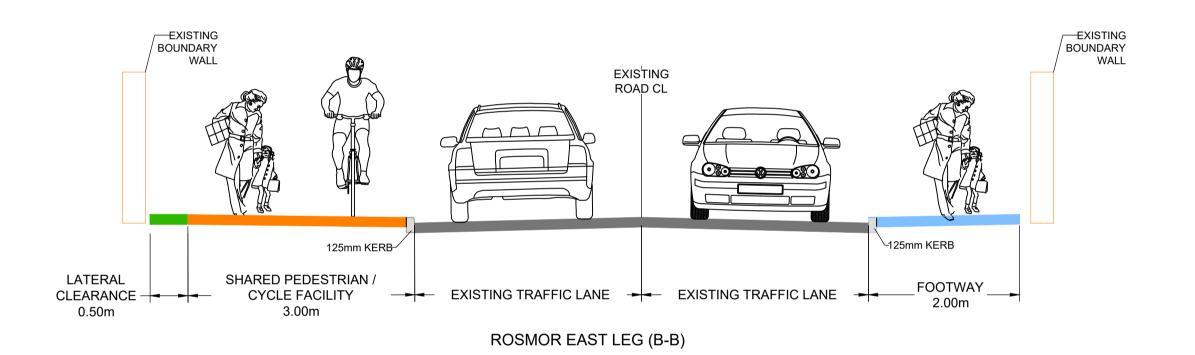
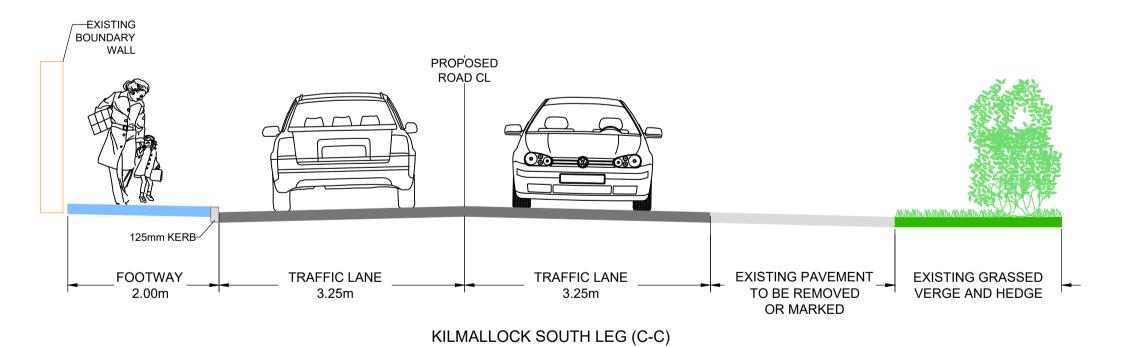
PART 8 PLANNING



KILMALLOCK NORTH LEG (A-A)





CROSS SECTIONS

Scale 1:50

No part of this document may be reproduced or transmitted in any form or stored in any retrieval system of any nature without the written permission of CCC as copyright holder except as agreed for use on the project for which the document was originally issued. Do not scale. Use figured dimensions only. If in doubt - Ask!

NOTE

- This drawing is the property of Limerick City & County Council. This drawing should not be relied on or used in circumstances other than those for which it was originally
- prepared and for which Limerick City & County Council was commissioned.

 2. No part of this document may be reproduced or transmitted in any form or stored in any retrieval system of any nature without the written permission of CCC as copyright holder expect as agreed for use on the project for which the document was originally issued. Do not scale. Use figured dimensions only. If in doubt Ask!

3. Co-ordinate system used is Irish Transverse Mercator.

LEGEND

P02	17/02/2022	PART 8 PLANNING	MV	RB	SC
P01	05/05/2022	PART 8 PLANNING	MV	RB	SC
P00	08/04/2022	FOR INFORMATION	MV	RB	SC
REV	DATE	DESCRIPTION	вү	СНК	APD





ROS MÓR, OLD CORK ROAD BUS STOP & ROUNDABOUT DESIGN

TYPICAL CROSS SECTIONS

RMR-CCC-PD-ZZ-DR-C-0201			
PRAWING NUMBER			
	AS SHOWN	A1	
	SCALE	SHEET SIZE	
	MV	SC	
	DRAWN	CHECKED/APPROVED	
		DRAWN	